LOS ANGELES COUNTY DEPARTMENT OF PUBLIC WORKS

BENCHMARKS



PALOS VERDES QUAD

2005 ADJUSTMENT 2005 BASELINE NAVD 88 DATUM FOOT/METER

PREFACE

The Department of Public Works level net is composed of more than 1,700 miles or 2720 kilometers of levels supporting in excess of 9,000 benchmarks. Previously when a major readjustment of the net was undertaken, to emphasize the complete break with previous elevations, the CY, CG, and CL, series benchmarks were re-labeled DY, DG, and DL, respectively. Beginning in 1993 the Baseline readjustment year will be indicated on Baseline BM's, as indicated below (*). Henceforth all BM numbers will be labeled as a Y, G, or L series that will no longer indicate the major adjustment year.

To facilitate the adjustment, indexing and distribution of the adjusted values of the net, the county territory was divided into 33 quads or areas. For the identification purposes each quad was given a name (i.e. "Rosemead"," La Mirada", and "Santa Fe"...etc). When benchmarks and elevations in the quad are used, the name of the bench and quad must be stated in the description, i.e.:

(*) BASELINE 90.057 L&BR IN CTR OF CB RET @ NE COR Y 9191 (1990) 295.461 LA HABRA BLVD & VALLEY HOME AVE

It is expected that this general adjustment will for the most part remain sound for 8 to 10 years. Updating constrained adjustments will continue in the future. When a quad is readjusted, new elevations will be published and the date of readjustment will be noted in the benchmark description. Two benchmarks with different adjustment dates will not normally agree with each other.

The basic accuracy of the net is reflected by an indicated field probable error of \pm 0.017 feet per mile (4mm per kilometer) of leveling as determined from conditions of closure. However, many years of experience in vertical control in the greater Los Angeles basin and Antelope Valley indicates that because of varying degrees of subsidence and heaving, the true datum is recovered only by obtaining substantial agreement of a number of benchmarks.

The users of this network of benchmarks are invited to assist in its maintenance by notifying this department of cases of obliteration, apparent mistakes in descriptions or elevations, and the disturbance of benchmarks.

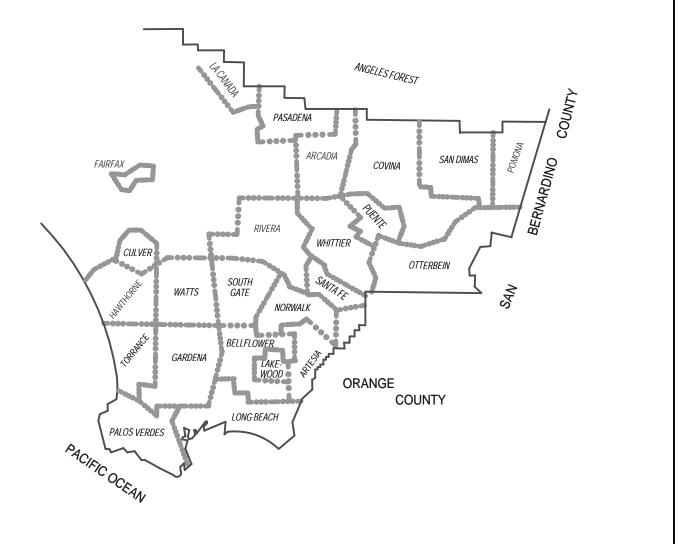
Datum: North American Vertical Datum of 1988 (NAVD88)

Note: NAVD 1988 minus approximately 2.3 feet (70 cm) equals NGVD 1929 Datum. For more accurate equations at individual benchmarks refer to previous publications.

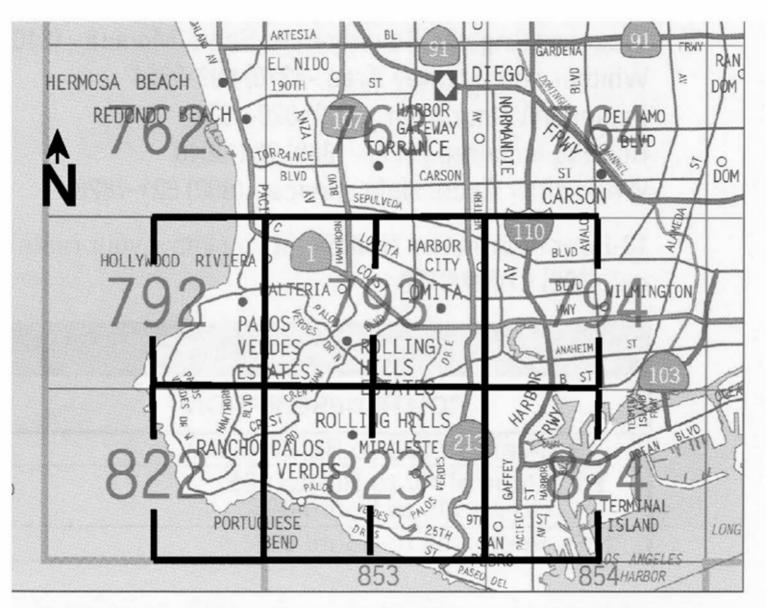
Abbreviations used in Benchmark Descriptions

Abbreviations	Descriptions	Abbreviations	Descriptions
ABUT	Abutment	LT	Lead and Tack
ALG	Along	LACE	Los Angeles City Engineer
ANG PT	Angle Point	LACS	La County Engineer
B/W	Back of Walk	LAFC	La County Flood Control
BCR	Begin Curb Return	L&BN	Lead and Bench Nail
BC	Begin Curve	L&BR	Lead and Brad
BLDG	Building	L&N	Lead and Nail
BM	Benchmark	L&SPK	Lead and Spike
BT SPK	Boat or Bolt Spike	L&T	Lead and Tack
BR CAP	Brass Cap Monument	MCR	Middle Curb Return
C B	Catch Basin	MKD	Marked
CTR	Center	MC	Middle Curve
C/L	Centerline	MON	Monument
C/L INT	Centerline Intersection	N/O	North of
C/L PROD	Centerline Produced	NR	Near
CONC	Concrete	OPP	Opposite
COR	Corner	PI	Point of Intersection
COE	Corps of Engineers	PK&W	PK Nail and Washer
CULV	Culvert	P/L	Property Line
CYN	Canyon	POST	Point on Simi-Tangent
СВ	Curb	PP	Power Pole
CS MON	Co. Eng. Monument	PVMT	Pavement
CT SPK	Cut Spike	PROD	Produced
DPW	Dept of Public Works	RD	Road
DR	Driveway	RDBM	Road Dept Benchmark
E/O	East of	RDBM TAG	Road Dept Benchmark Tag
ECR	End Curb Return	RR	Railroad
EC	End Curve	R/W	Right of Way
ENT	Entrance	SDMH	Storm Drain Manhole
FL	Flow line	SMH	Sewer Manhole
FTG	Footing	SPK	Spike
FRWY	Freeway	ST&W	Spike Tin and Washer
F/W	Front of Walk	S/O	South of
GAR	Garage	TP	Telephone Pole
HDWL	Head Wall	USC&GS	US Coast and Geodetic
_			Survey
HSE	House	USGS	US Geological Survey
HWY	Highway	WK	Walk
INT	Intersection	W/O	West of
IP	Iron Pipe		

COUNTY KERN COUNTY LANCASTER LANCASTER LANC WEST LANCASTER LANC PALMDALE LLANO VENTURA COUNTY MALIBU PACIFIC OCEAN



PALOS VERDES QUAD INDEX



NUMBERS REFER TO THOMAS BROS PAGE NUMBERS

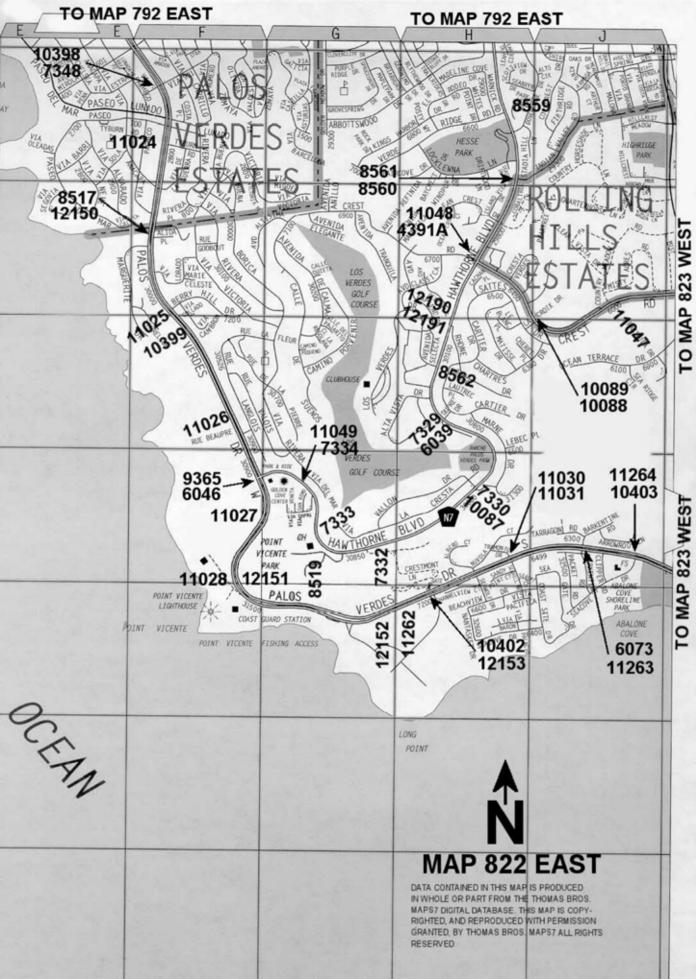
EACH THOMAS BROS PAGE IS DIVIDED INTO TWO INDEX PAGES EAST AND WEST

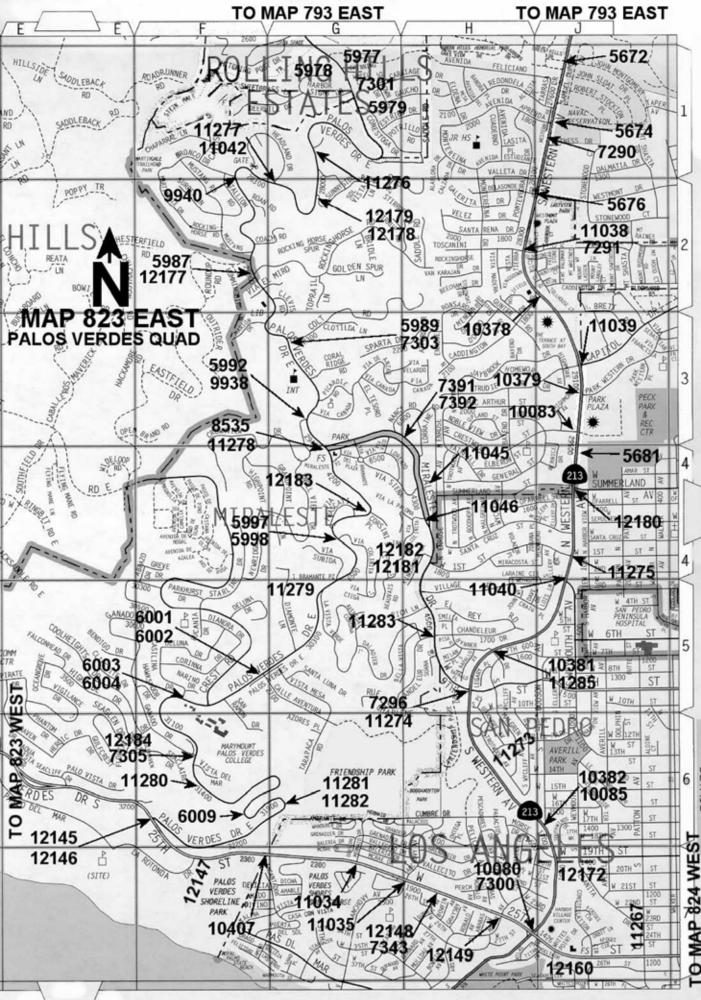


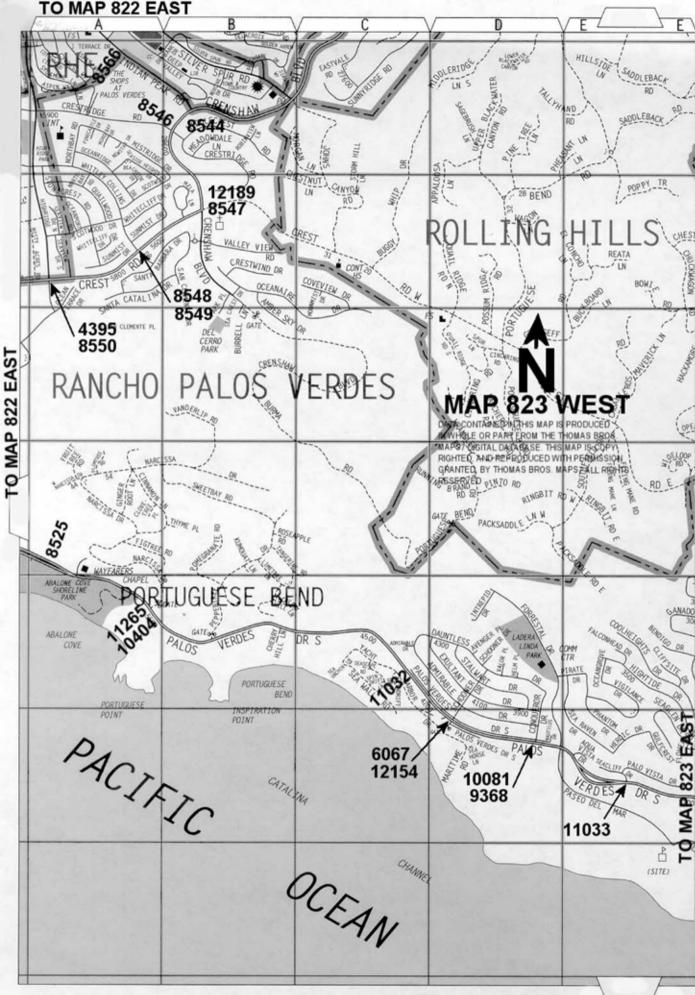


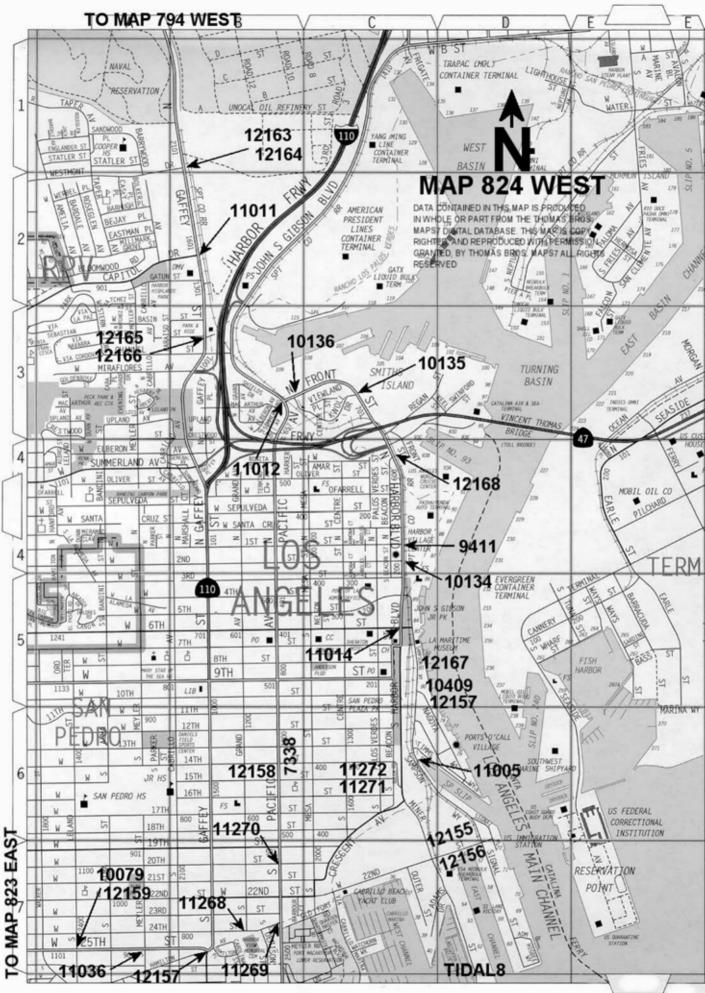












QUAD YEAR	ELE FOOT/	DESCRIPTION METER	BM N	IUMBER
BASELINE (2005)	71.167 21.692	L&T IN W CB 300MM(1FT) S/O BCR @ SW COR LOMITA BLVD & OAK ST	ΓΥ	3518
BASELINE (2005)		L&BN IN S CB 300MM(1FT) E/O BCR @ SE COR LOMITA BLVD & WOODWARD AVE	Y	3519
BASELINE (2005)		L&BN IN N CB 600MM(2FT) W/O BCR @ NW COR NARBONNE AVE & PACIFIC COAST	Y	3529
PALOS VERDES (2005)		L&BN IN WLY CB INDIAN PEAK RD 9M WLY C/L & 100M NWLY/O C/L CROSSFIELD DR	Y	4366A
PALOS VERDES (2005)		L&BN IN ELY CB INDIAN PEAK RD 9M ELY/O C/L & 11.3M SLY C/L DRW'TO MALL @ BLDG #41 NR F HYD	Υ	4367A
PALOS VERDES (2005)		RDBM TAG IN E CB 12.2M S/O BCR @ SE COR INDIAN PEAK RD & HAWTHORNE BL 32M S & 9M E/O C/L INT	Y	4370A
PALOS VERDES (2005)		L&SPK IN N CB 2.4M W/O BCR OF ISLE @ NW COR HAWTHORNE BLVI & SHOREWOOD RD 16.5M W & 12.2M N/O C/L INT) Y	4371
PALOS VERDES (2005)		L&SPK IN S CB 14.6M W/O BCR @ SW COR HAWTHORNE BLVD & WOODBROOK RD 32M W & 12.2M S/O C/L INT	Y	4372
PALOS VERDES (2005)		L&SPK IN N CB 3.4M E/O BCR @ NE COR HAWTHORNE BLVD & GRAYSLAKE RD 16.8M E & 12.5M N/O C/L INT	Y	4373
PALOS VERDES (2005)		L&SPK IN N CB HAWTHORNE BL 12.2M N/O C/L & 16M W/O WLY P/L HSE #27867 (@ EDISON SUB STA)	Y	4374
PALOS VERDES (2005)		L&BN S END C B 12.2M S/O C/L HAWTHORNE BLVD & 148M WLY/O RIDGEGATE DR	Y	4378
PALOS VERDES (2005)		RDBM TAG IN N CB NR C B @ NE COR HAWTHORNE BLVD & CREST RD 25M E & 12.2M N/O C/L INT	Y	4391A
PALOS VERDES (2005)	,	RDBM TAG N CB 600MM ELY/O ELY C B 12.2M NLY C/L CREST RD & 250M WLY/O C/L HIGHRIDGE RD	Υ	4395
PALOS VERDES (2005)		RDBM TAG IN NLY END C B 500MM S/O CF 13.7M SLY OF C/L PALOS VERDES DR N & 1.2M ELY/O C/L PROD MASONGATE DR	Υ	4425
PALOS VERDES (2005)		RDBM TAG IN S GATE POST BASE SLY MOST DRWY TO GREEN HILLS CEMETERY 27501 WESTERN AVE 21M(69FT) W/O C/L & 5M(16.4FT) S/C C/L DRWY $8.5M(28FT)$ W/O CF		5672
PALOS VERDES (2005)		L&SCREW IN SW COR C. B. 14.6M(48FT) N/O BCR @ NW COR WESTERN AVE (SER RD W) & AVENIDA APRENDA 28M(92FT) N/O & 6.7M(22FT) W/O C/L INT	Y	5674
PALOS VERDES (2005)		L&BN IN CTR C. B. 2.7M(9FT) S/O BCR @ SW COR WESTERN AVE & DELASONDE DR	Υ	5676
PALOS VERDES (2005)		L&T IN W CB 4.3M(14FT) N/O SLY MOST DRWY TO BLDG # 29601 WESTERN AVE (MOTEL) 12.2M(40FT) W/O C/L & 220M(0.1MI) S/O CRESTWOOD ST	Y	5681

QUAD YEAR	ELEV FOOT/METER	DESCRIPTION	BM N	UMBER
BASELINE (2005)	139.352 L&BN IN S C 42.475 W/O C/L PR	CB PACIFIC COAST HWY 11.6M(38FT) S/O C/L & 5.5M(18FT) OD REED DR	Y	5794
BASELINE (2005)	141.481 L&SCREW I 43.124 HWY & CRE	N N CB 300MM(1FT) W/O BCR @ NE COR PACIFIC COAST NSHAW BL	Υ	5795
BASELINE (2005)	142.880 RDBM TAG 43.550 HWY & CRE	IN N CB 300MM(1FT) E/O BCR @ NW COR PACIFIC COAST ENSHAW BLVD	Υ	5796
PALOS VERDES (2005)		IN N CB 305M(0.2MI) W/O C/L WESTERN AVE & 17.1M(56FT LOS VERDES DR N (OPP BLDG #52) & 10.7M(35FT) E/O C.B.) Y	5949
PALOS VERDES (2005)		IN S CB PALOS VERDES DR N 600MM(2FT) E/O C. B. & W/O C/L WESTERN AVE (@ BLDG #52 APT COMPLEX)	Y	5950
PALOS VERDES (2005)	92.551 VERDES DR	IN N CB 300MM(1FT) E/O C. B. 17M(56FT) N/O C/L PALOS R N & 6.1M(20FT) W/O C/L PROD ELY MOST DRWY ROLLING NANT CHURCH #2222	Y	5953
PALOS VERDES (2005)	92.600 VERDES DF	IN S CB 300MM(2FT) E/O C. B. 17M(55.5FT) S/O C/L PALOS R N & 14M(46FT) E/O C/L ELY MOST DRWY TO ROLLING ENANT CHURCH #2222	Y	5954
PALOS VERDES (2005)	319.392 L&BR IN E C 97.351 MONTECILL	CB 8.2M(27FT) N/O BCR @ NE COR PALOS VERDES DR N & LO DR	Υ	5955
PALOS VERDES (2005)		IN E CB 300MM N/O BCR @ NE COR PALOS VERDES DR N 821.3 M N 84 M E/O C/L INT	kΥ	5967
PALOS VERDES (2005)		IN W CB 300MM N/O BCR @ NW COR PALOS VERDES DR N .N 21.3M N & 4M W/O C/L INT	Y	5968
PALOS VERDES (2005)		IN E CB 300MM N BCR @ NE COR ROANWOOD DR & PALOS R N 22M N & 4.6M E/O C/L INT	S Y	5970
PALOS VERDES (2005)		CR @ NW COR ROANWOOD DR & PALOS VERDES DR N .1M W/O C/L INT MKD (BM)	Υ	5971
PALOS VERDES (2005)	468.654 L&BN NR M6 142.846 18.3M N & 1	CR @ SE COR HAWTHORNE BLVD & PALOS VERDES DR N 7.4M E/O C/L INT	Y	5973
PALOS VERDES (2005)		IN CONC FTG 150MM E/O E SIDE OF LARGE STONE MON @ LOS VERDES DR N & HIDDEN VALLEY RD 18M E & 10.1M) Y	5976
PALOS VERDES (2005)		IN N CB @ NE COR PALOS VERDES DR E & SPINNING 12.5M E & 4M N/O C/L INT	Y	5977
PALOS VERDES (2005)	399.850 CS TAG IN 5 121.875 DR 12.5M E	S CB @ SE COR PALOS VERDES DR E & SPINNING WHEEL & 4M S/O C/L INT	Υ	5978
PALOS VERDES (2005)		N CB 600MM E BCR @ NE COR PALOS VERDES DR E & GA DR 18.6M E & 9M N/O C/L INT	Y	5979
PALOS VERDES (2005)		IN SLY ROCK WALL @ ENT TO ROCKING HORSE RD 12.2M O C/L INT PALOS VERDES DR E	Y	5987
PALOS VERDES (2005)	807.292 RDBM TAG 246.063 N & 12.2M E	IN E CB @ NE COR PALOS VERDES DR E & COLT RD 13.4M E/O C/L INT	Υ	5989

QUAD YEAR	ELEV FOOT/METER	DESCRIPTION	BM N	IUMBER
PALOS VERDES (2005)		N N CB E END DRWY 13M N/O C/L CROWNVIEW DR & 22M PALOS VERDES DR E	Υ	5992
PALOS VERDES (2005)		G IN CONC CLEAN OUT BOX OF 900MM CMP @ NE COR ERDES DR E & VIA COLINITA 22.3M N & 13.1M E/O C/L INT	Υ	5997
PALOS VERDES (2005)	785.299 L&BR IN N 239.360 VERDES I	N CB VIA COLINITA 4.6M N/O C/L & 24.4M E/O C/L PALOS DR E STMPD (BM)	Y	5998
PALOS VERDES (2005)		ECB 300MM N BCR @ NE COR PALOS VERDES DR E & CALLE RA 10.7M N & 11.6M E/O C/L INT	Υ	6001
PALOS VERDES (2005)		CB 300MM S/O BCR @ SE COR PALOS VERDES DR E & /ENTURA 10.7M S & 11.6M E C/L INT	Υ	6002
PALOS VERDES (2005)		G N CB 300MM E BCR @ NE COR PALOS VERDES DR E & DR 12.2M N & 16.8M E/O C/L INT	Υ	6003
PALOS VERDES (2005)		G N CB 4.6M W/O BCR @ NW COR PALOS VERDES DR E & DR 12.2M N & 20.4M W/O C/L INT	Υ	6004
PALOS VERDES (2005)		ON IN WELL 10IN DN 8.5M E/O C/L PALOS VERDES DR E & VISTA DEL MAR 1.2M E/O S END GUARD RAIL MKD (6009 -	Υ	6009
PALOS VERDES (2005)		1 TAG IN N CB 600MM(2FT) W/O BCR @ NW COR RNE BLVD & DUPRE DR	Υ	6039
PALOS VERDES (2005)		MON IN CTR C. B. 1.2M(4FT) S/O SLY CF 2.5M(8.2FT) E/O BCR R HAWTHORNE BLVD & PALOS VERDES DR W MKD (S 1053	Y	6046
PALOS VERDES (2005)		G W CB 300MM S BCR @ NWLY COR 44.2M NLY C/L SILVER & 4M WLY C/L RUSTLER LN	Υ	6048
PALOS VERDES (2005)		G IN SLY CB KINGPINE RD 300MM E/O BCR 5.5M S/O C/L & Y/O C/L SILVER SPUR RD	Y	6050
PALOS VERDES (2005)		G IN W CB (SERV ISL) 300MM N/O BCR @ NW COR 11.6M N/O R SPUR RD & 9.8M W/O C/L WILLOW WOOD RD	Y	6051
PALOS VERDES (2005)		BR DISC IN W CB @ S END C. B. 5.5M(18FT) W/O C/L ER DR & 35.4M(116FT) N/O C/L PALOS VERDES DR S MKD (T))	Y	6067
PALOS VERDES (2005)		BR DISC IN NW COR C. B. 9.8M(32FT) N/O C/L PALOS VERDES BBL) & 18.6M(61FT) E/O C/L BARKENTINE RD MKD (U 1053	S Y	6073
BASELINE (2005)	98.815 SPK&L IN 30.119 INT PACIF THE CON	NW COR C.B. IN S CB 11.6M(38FT) S/O & 64M(211FT) E/O C/L FIC COAST HWY & CALLE MAYOR "BM 21-55A" CHISELED IN CRETE	Y	6926
BASELINE (2005)	40.284 COAST H	MON W END CONC CULV 11.3M(37FT) S/O C/L PACIFIC WY 141M(0.1MI) E/O INT PASEO DE GRACIA OPP FROM & FT) E/O MCCORMICK MORTUARY MKD (X-1053 1960)	Y	6927

QUAD YEAR	ELEV FOOT/METER	DESCRIPTION B	BM N	UMBER
BASELINE (2005)	15.736 COR A	SS BR DISC FL 2.4M(8FT) N/O CF & 3.8M(12.3FT) E/O CF @ NE VE I & ESPLANADE AVE 12.2M(40FT) N/O & 13.4M(44FT) E/O C/L ID (D 768 1945)	Y	7240
BASELINE (2005)		SS MON FLUSH @ SW COR BRIDGE ON ANAHEIM ST 9.1M(30FT) 152M(498FT) ELY GAFFEY ST MKD (Z 50 1926 RESET 1945)	Y	7285
BASELINE (2005)	16.822 SE CO	SS MON FL NR S COR SQ CONC PAD 108M(354FT) SLY BCR @ R GAFFEY ST & ANAHEIM ST 17M(56FT) ELY/O C/L GAFFEY ST E 770 1945) 5M(16.4FT) E/O ELY CB	Υ	7286
PALOS VERDES (2005)		IN E CB 1.2M(4FT) N/O MAIN ENT TO APT BLDG # 27980 ERN AVE & 100M(328FT) S/O C/L AVENIDA APRENDA	Y	7290
PALOS VERDES (2005)		MON IN C. B. 3.7M(12FT) W/O BCR @ SW COR WESTERN AVE & NINI DR MKD (BM 35-5A 1964 RE 5869)	Υ	7291
PALOS VERDES (2005)	419.762 L&N IN 127.944 ST	N CB 300MM(1FT) E/O BCR @ NE COR WESTERN AVE & NINTH	Y	7296
PALOS VERDES (2005)	114.004 COR W	MON IN WELL 250MM(0.8FT) DN 500MM(1.6FT) S/O CF @ SWLY /ESTERN AVE & 25TH ST 48M(158FT) WLY & 10M(33FT) S/O C/L ID (BM 34-7 1953 RE 63)	Y	7300
PALOS VERDES (2005)		SPK IN NW COR C B @ NW COR PALOS VERDES DR E & OR SIGHT DR 1.8M N/O BCR 15.2M N & 12.2M W/O C/L INT	Y	7301
PALOS VERDES (2005)		MON IN CONC FTG TO MOST NLY PILLAR @ ENT TO COLT RD N/O C/L & 13.1M E/O C/L PALOS VERDES DR E MKD (BM 36-12	Υ	7303
PALOS VERDES (2005)		TAG 300MM SLY BCR @ SWLY COR PALOS VERDES DR E & DO DR 18.9M SLY & 12.2M WLY C/L INT	Y	7305
PALOS VERDES (2005)		MON IN NE COR C B 12.5M N C/L HAWTHORNE BLVD & 43M W/O PRE DR MKD (50-19 1965)	Υ	7329
PALOS VERDES (2005)		MON IN SE COR C B 13.4M E/O C/L HAWTHORNE BLVD & 19M L VALLON DR MKD (BM 50-20 1965)	Υ	7330
PALOS VERDES (2005)		MON IN NELY COR C B 13M NLY C/L HAWTHORNE BLVD & 410M O VALLON DR MKD (BM 50-21 1965)	Y	7332
PALOS VERDES (2005)	116.435 W/O C/	MON IN SMALL HDWL 15M NLY/O C/L HAWTHORNE BLVD & 26M L PROD DRWY TO RANCHO PALOS VERDES CITY HALL MKD -22 1965 RE 5869)	Υ	7333
PALOS VERDES (2005)		N IN C B 1.8M NLY BCR @ NELY COR HAWTHORNE BLVD & VIA A 26M NLY & 6.1M ELY C/L INT MKD (BM 50-23 1965)	Y	7334
PALOS VERDES (2005)	21.974 600MM	SS BR DISC IN CONC PAD FL @ SW COR MESA ST & 15TH ST $(2FT)$ SW/O INT BK EDGES OF WK 9M(30FT) W/O & 9M(30FT) S/O MKD (H 768 1945)	Y	7338
PALOS VERDES (2005)	117.352 GUNNE	MON IN WELL 300MM(1FT) S/O CF @ SWLY COR 25TH ST & ELL AVE & 74M(243FT) W/O & 10M(33FT) S/O C/L INT MKD (BM 53 RE 63)	Y	7343

QUAD YEAR	DESCRIPTION I ELEV FOOT/METER	3 M N	IUMBER
PALOS VERDES (2005)	241.383 CS BR DISC IN C. B. 1.2M(4FT) N/O NLY CF 2.4M(8FT) E/O BCR @ NE 73.574 COR PALOS VERDES DR W & VIA ZUMAYA MKD (BM 34-30A 1960 RE 5869)	Y	7348
PALOS VERDES (2005)	286.734 USC&GS BR DISC IN CONC PAD 450MM(1.5FT) W/O WLY CF NR S END 87.397 C. B. @ HSE #1717 PALOS VERDES DR W (W BBL) 5.7M(18.5FT) W/O C/L & 9.6M(31.5FT) S/O C/L ALLEY 80M(263FT) S/O C/L VIA MARGATE MKD (E 169 1953)	Y	7350
PALOS VERDES (2005)	218.762 USC&GS BR DISC IN CONC BASE @ CTR & N SIDE OF A LARGE 66.679 FOUNTAIN @ PALOS VERDES ESTATES MALAGA COVE PLAZA 38.4M(126FT) S/O C/L PALOS VERDES DR W & 50.5M(166FT) W/O C/L VIA CHICO MKD (G-169 1933)	Y	7355
PALOS VERDES (2005)	172.048 CSBM MON IN WELL @ BCR 1.2M(4FT) W/O CF NW COR PALO VERDES 52.440 BLVD & CALLE MAYOR MKD (TOR 9.3 RE 55)	Y	7357
PALOS VERDES (2005)	642.394 CS MON IN WELL 11.6M SLY FR SELY COR CONC DRWY TO HSE #4201 195.802 MIRALESTE DR 500MM W/O W CB @ HSE #4205 MKD (BM 36-9 1945)	Υ	7391
PALOS VERDES (2005)	638.573~ L&BN 300MM NLY C B IN W CB MIRALESTE DR BETWEEN HSES #4205 194.638 & #4209 MKD (BM)	Y	7392
BASELINE (2005)	78.486 RDBM TAG IN E CB 1M(3.3FT) N/O BCR @ NE COR PACIFIC COAST 23.923 HWY & ANZA AVE	Y	8396
BASELINE (2005)	106.022 RDBM TAG E CB 1.7M(5.6FT) S/O BCR @ NE COR PACIFIC COAST HWY 32.316 & CALLE MAYOR	Υ	8398
BASELINE (2005)	131.844 RDBM TAG IN N CB @ ST LIGHT 117.7M(386FT) E/O C/L PASEO DE 40.186 GRACIA & 11.3M(37FT) N/O C/L PACIFIC COAST HWY @ ELY P/L #1998	Y	8399
BASELINE (2005)	112.047 RDBM TAG IN S CB 600MM(2FT) E/O BCR @ SE COR PACIFIC COAST 34.152 HWY & VISTA DEL PARQUE	Y	8400
BASELINE (2005)	87.372 USC&GS BR DISC IN WK 430MM(1.4FT) S/O CF @ SE COR PACIFIC 26.631 COAST HWY & PALOS VERDES BLVD (MOST ELY) 12.2M(40FT) S/O & 35.3M(115FT) E/O C/L INT MKD (E 768 RESET 1962)	Y	8402
BASELINE (2005)	70.348 RAMSET IN SW CB RET 3.7M(9FT) E/O BCR @ SW COR AVE I & 21.442 PACIFIC COAST HWY	Y	8403
BASELINE (2005)	35.707 RDBM TAG IN E CB 1.2M(4FT) S/O BCR @ SE COR LOMITA BLVD & 10.884 VERMONT AVE	Υ	8417
BASELINE (2005)	38.428 LACE MON FL 1.2M(4FT) S/O CF @ SW COR LOMITA BLVD & VERMONT 11.713 AVE 14M(46FT) S/O & 23.2M(76FT) W/O C/L INT MKD (PBM 21-06880)	Y	8418
BASELINE (2005)	57.958 LACE MON FL 1.2M(4FT) W/O CF @ SW COR LOMITA BLVD & 17.666 PETROLEUM AVE 22.3M(73FT) S/O & 7M(23FT) W/O C/L INT MKD (PBM 21-06881 1967)	Y	8419
BASELINE (2005)	70.482 RDBM TAG IN CB 600MM(2FT) E/O BCR @ SE COR LOMITA BL & 21.483 NORMANDIE AVE	Y	8420
BASELINE (2005)	140.240 USC&GS MON IN CB 600MM(2FT) W/O BCR @ SW COR PACIFIC COAST 42.745 HWY & VIANNA AVE MKD (E 767 RESET 1960)	· Y	8424

QUAD YEAR	ELE\ FOOT/I	V DESCRIPTION E METER	3M N	IUMBER
PALOS VERDES (2005)	90.571	CSBM MON FL 600MM(2FT) W/O WLY CF @ NWLY COR PALOS VERDES DR W & PASEO DEL MAR 23.5M(77FT) W C/L (W BBL) & 42M(138FT) N/O C/L INT MKD (BM 34-33A 1970 RE 5869)	Y	8516
PALOS VERDES (2005)	82.674	CS BR DISC ON E SIDE @ BASE OF LARGE ROCK 4M(13FT) W/O ELY CF C/L MEDIAN PALOS VERDES DR W & 9.4M(31FT) N/O C/L PROD ALIDA PL MKD (BM 34-29A 1964 RE 5869)	Y	8517
PALOS VERDES (2005)	61.689	CSBM BR CAP MON 10.4M(34FT) S/O C/L PALOS VERDES DR S (S BBL) & 1.9K(1.2MI) SELY/O HAWTHORNE BL @ 5.6M(18FT) S/O CREST OF HILL MKD (BM 34-24B 1964 RE 5869)	Y	8519
PALOS VERDES (2005)		RDBM TAG IN NW COR C. B. 7M(23FT) N/O C/L PALOS VERDES DR S (N BBL) & 236M(0.15MI) W/O ENT TO WAYFARERS CHAPEL	Υ	8525
PALOS VERDES (2005)		FLAT HD SPK&L IN N CB NR C. B. 5.2M(17FT) W/O BCR @ NW COR PALOS VERDES DR N & SENATOR AVE	Y	8529
PALOS VERDES (2005)		LS TAG #2602 600MM(2FT) E/O BCR @ NE COR PALOS VERDES DR N $\&$ ROLLING VISTA DR	Υ	8530
PALOS VERDES (2005)		L&BR IN WLY CB 900MM NLY BCR 28M NLY PALOS VERDE DR N & 12.8M WLY/O C/L CRENSHAW BLVD MKD (BM)	Υ	8532
PALOS VERDES (2005)		RDBM TAG 600MM(2FT) N/O BCR @ NW COR WESTERN AVE & PENINSULAR VERDE DR	Y	8533
PALOS VERDES (2005)		RDBM TAG 300MM(1FT) E/O BCR IN RET @ SW COR WESTERN AVE & PENINSULA VERDE DR (NR C. B.)	Υ	8534
PALOS VERDES (2005)		L&BN IN SE COR C B 900MM S/O S CF MIRALESTE PLAZA 12.2M S/O C/L & 35M E/O C/L PALOS VERDES DR E MKD (BM)	. Y	8535
PALOS VERDES (2005)		L&LS#5411 TAG IN CB 300MM(1FT) S/O BCR @ SWLY COR INDIAN PEAK RD & CRENSHAW BLVD	Y	8544
PALOS VERDES (2005)		RDBM TAG 300MM N/O BCR @ NELY COR 12.2M ELY C/L CRENSHAW BLVD & 19M NLY C/L CRESTRIDGE RD	Y	8546
PALOS VERDES (2005)	1,204.373 367.094	RD TAG NR MCR @ SE COR CRENSHAW BLVD & CREST RD	Υ	8547
PALOS VERDES (2005)	360.727	CO ENGR MON FL IN NELY COR C.B. 12.5M(41FT) SLY C/L CREST RD & 40M(131FT) NELY/O C/L WHITLEY COLLINS DR MKD (BM 50-14A 1970 RE 5869)	Υ	8548
PALOS VERDES (2005)		L&BR IN CTR OF CB RET OF ISLAND @ C/L WHITLEY COLLINS DR 15.2M NLY C/L CREST RD	Υ	8549
PALOS VERDES (2005)	•	RDBM TAG IN CB RET 300MM S/O BCR @ NELY COR 23M NLY C/L CREST RD & 11.6M ELY/O C/L HIGHRIDGE RD	Y	8550
PALOS VERDES (2005)		RDBM TAG IN E CB 300MM N/O C B 9.1M E/O C/L SILVER SPUR RD $\&$ 81M S/O C/L VIA DE LA VISTA	Y	8552
PALOS VERDES (2005)		L&BR IN N CB 9.8M W/O BCR @ NW COR HAWTHORNE BLVD & SILVER SPUR RD 10M N & 30.5M W/O C/L INT	Υ	8553

QUAD YEAR	ELE FOOT/	DESCRIPTION METER	BMN	IUMBER
PALOS VERDES (2005)		RD TAG IN NLY CB HAWTHORNE BLVD 12.2M N/O C/L & 15M ELY OF C/L INDIAN PEAK RD	Y	8555
PALOS VERDES (2005)		RDBM TAG IN CB 5.2M W/O BCR @ SWLY COR 12.2M S C/L HAWTHORNE BL & 27.4M W/O C/L HIGHRIDGE RD	Υ	8556
PALOS VERDES (2005)		RD TAG IN NW CB RET 4.6M S/O BCR 12.8M W & 13M N/O C/L INT HAWTHORNE BLVD & SAN NICOLAS DR	Y	8557
PALOS VERDES (2005)		RDBM TAG IN E CB @ BCR NE COR HAWTHORNE BLVD & SEAMOUNT DR 12.2M E & 13.7M N/O C/L INT	Y	8558
PALOS VERDES (2005)		L&BN NR CTR C B 12.2M W/O C/L HAWTHORNE BLVD & 91.4M N/O C/L VERDE RIDGE RD	Y	8559
PALOS VERDES (2005)		L&BN IN NW COR C B 13.4M W/O C/L HAWTHORNE BLVD & 13.7M N/O C/L PROD INDIAN VALLEY RD	Υ	8560
PALOS VERDES (2005)		L&RE TAG #9183 300MM S/O BCR @ SE COR HAWTHORNE BL & INDIAN VALLEY RD 12.2M E & 15.8M S C/L INT	Y	8561
PALOS VERDES (2005)		CS MON IN C B 12.2M W/O C/L HAWTHORNE BLVD & 85M N/O C/L LAS VERDES DR MKD (BM 50-18)	Υ	8562
PALOS VERDES (2005)		L&T IN CONC STEP 11M ELY/O C/L INDIAN PEAK RD & 360M SLY/O CROSSFIELD DR @ PARKING LOT TO BLDG STMPD (BM) M NWLY OF CRENSHAW BLVD	Y	8566
BASELINE (2005)		USC&GS MON IN CONC 400MM(1.3FT) NE/O ANG PT IN CH LINK FENCE 13.4M(44FT) W/O C/L #2981 GAFFEY ST & 4.8M(15.5FT) N/O C/L AGAJANIAN DR (PVT) MKD (J 770 1945)	∃ Y	8573
PALOS VERDES (2005)		L&BN IN SLY CB 5.8M S/O C/L ROLLING MEADOWS RD & 23M W/O C/L PALOS VERDES DR N	Y	8964
PALOS VERDES (2005)		RDBM TAG IN NLY CB 600MM E/O CB END @ NE COR PALOS VERDES DR N & PONDEROSA LN 30M E & 5.8M N/O C/L INT	Υ	8965
PALOS VERDES (2005)		RDBM TAG S CB 300MM E BCR @ SE COR PALOS VERDES DR N & VIA VALMONTE 15.2M E & 5.2M E/O C/L INT	Y	8966
PALOS VERDES (2005)		RDBM TAG IN CB RET 300MM W/O BCR @ NE COR PALOS VERDES DF N & VIA LAS VEGAS 21.3M N & 16.8 M E/O C/L INT	R Y	8968
PALOS VERDES (2005)		RDBM TAG 5.5M ELY BCR @ NELY COR PALOS VERDES DR N & VIA COLUSA 21.3M NLY & 16.5M ELY C/L INT (@ W END C B)	Υ	8969
PALOS VERDES (2005)		RDBM TAG IN N CB ISLAND 1.2M E/O CB END @ SE COR PALOS VERDES DR N (W BOUND) & VIA COLUSA 14M E & 5.5M S/O C/L INT (@ W END C B)	Y	8970
PALOS VERDES (2005)		RDBM TAG IN CONC DRWY 5M N/O CF HSE #2905 PALOS VERDE DR N 20M N/O C/L & 36M E/O C/L VIA ALAMEDA	ΙY	8971
BASELINE (2005)		RDBM TAG IN N CB 1.5M(5FT) E/O BCR @ NE COR PACIFIC COAST HWY & PALOS VERDES BL	Y	9351
BASELINE (2005)		RDBM TAG IN S CB 300MM(1FT) E/O BCR @ SE COR PACIFIC COAST HWY $\&$ ANZA AVE	Υ	9353

QUAD YEAR	ELE\ FOOT/I		M N	UMBER
PALOS VERDES (2005)	51.147	CSBM MON IN SELY COR CONC JUNC BOX 3.7M(12FT) N/O N CB PALOS VERDES DR W & 97M(318FT) W/O INT (SER RD FR THE S) 483M(0.3MI) W/O VIA DEL PUENTE MKD (BM 34-36A 1964 RE 5869)	Υ	9362
PALOS VERDES (2005)		RDBM TAG IN W END C. B. 1.8M(6FT) E/O BCR @ NE COR PALOS VERDES DR W & HAWTHORNE BLVD	Υ	9365
PALOS VERDES (2005)		RD BM TAG IN N CB @ E END C. B. 3M(10FT) E/O BCR @ NE COR PALOS VERDES DR S & CONQUEROR DR	Υ	9368
BASELINE (2005)		RDBM TAG IN N CB 9.6M(31.5FT) E/O BCR @ NE COR LOMITA BLVD & WESTERN AVE	Y	9404
BASELINE (2005)		L&BR IN CB RET 4.6M(15FT) E/O BCR @ NW COR LOMITA BL & NARBONNE AVE	Y	9405
BASELINE (2005)		RDBM TAG IN N CB 600MM(2FT) E/O BCR @ NE COR PACIFIC COAST HWY & ROBINSON WAY (TO THE N)	Y	9408
BASELINE (2005)		RDBM TAG IN CB RET 600MM(2FT) E/O BCR @ NW COR PACIFIC COAST HWY & ROBINSON WAY (TO THE N)	Y	9409
BASELINE (2005)		L&BR IN S CB 600MM(2FT) W/O BCR @ SW COR PACIFIC COAST HWY & WINLOCK DR	Y	9410
BASELINE (2005)		USC&GS MON IN C. B. 1.2M(4FT) E/O CF 1.8M(6FT) N/O BCR @ NE COR HARBOR BL & 1ST ST MKD (G 970 1964)	Y	9411
PALOS VERDES (2005)		RDBM TAG IN W CB 300MM(1FT) S/O BCR @ SW COR WESTERN AVE & PALOS VERDES DR N	Y	9914
PALOS VERDES (2005)		RDBM TAG 300MM E/O BCR @ NE COR HAWTHORNE BLVD & GRANVIA ALTAMIRA 19.5M E & 12.2M N/O C/L INT	Y	9916
PALOS VERDES (2005)		RDBM TAG 300MM E/O BCR @ SE COR HAWTHORNE BL & RIDGEGATE DR 15.8M E & 12.2M S/O C/L INT	Y	9917
PALOS VERDES (2005)		L&BN IN CB 2.1M N/O END NE COR PALOS VERDES DR N & HIDDEN VALLEY RD 26.5M N & 4.9M E/O C/L INT	Υ	9918
PALOS VERDES (2005)		L&T IN ELY CB 1.5M NLY/O BCR @ NE COR CRENSHAW BLVD & CREST RD 15M NLY & 12.8 ELY/O C/L INT	Y	9919
PALOS VERDES (2005)		L&T IN ELY CB 300MM S/O BCR @ SE COR CRENSHAW BLVD & CREST RD 13.7M SLY & 12.8M ELY/O C/L INT	Υ	9920
PALOS VERDES (2005)		L&BN IN ELY CB 300MM N/O BCR @ NE COR CRENSHAW BL & ROLLING HILLS RD 19.2M N & 12.8M E C/L INT	Υ	9921
PALOS VERDES (2005)		L&T IN CB RET 1.8M N/O BCR @ SE COR CRENSHAW BL & ROLLING HILLS RD 16.2M S & 13.1M E/O C/L INT	Y	9922
PALOS VERDES (2005)		RDBM TAG IN ELY CB MARINA DR 300MM SLY BCR 4.6M ELY C/L & 23M SLY/O C/L SILVER SPUR RD	Υ	9925
PALOS VERDES (2005)		RDBM TAG IN NWLY COR CONC VAULT 6.7M NLY/O C/L SILVER SPUR RD & 49.7M ELY C/L RANGE HORSE LANE	Y	9926

	QUAD /EAR	ELE' FOOT/	V DESCRIPTION METER	BM N	UMBER
P	ALOS VERDES (2005)		RDBM TAG IN W CB 1.5M N/O BCR 9M W/O C/L SILVER SPUR RD & 23M N/O C/L MONTEMALAGA DR	ΙY	9927
P	ALOS VERDES (2005)		LA CO TAG IN S CB 3M(10FT) W/O BCR @ SW COR SILVER SPUR RD & MONTEMALAGA DR	Υ	9928
P	ALOS VERDES (2005)		RDBM TAG IN E CB 5.5M N/O BCR 9M E/O C/L SILVER SPUR RD & 21M N/O C/L VIA DE LA VISTA	Y	9930
P	ALOS VERDES (2005)		RDBM TAG IN E CB 8.5M E/O C/L SILVER SPUR RD & 228M N/O C/L BASSWOOD AVE NR TOP OF HILL 17M S/O ENT GATE TO BALL FIELD	Y	9931
P	ALOS VERDES (2005)		RDBM TAG IN BOX CULVERT 1.8M W/O W BCR 22M W/O C/L SILVER SPUR RD & 5.5M S/O C/L BASSWOOD AVE	Υ	9932
P	ALOS VERDES (2005)		L&SPK IN N CB CROWNVIEW DR 10.4M N/O C/L & 28M W/O C/L PALOS VERDES DR E MKD (BM)	Υ	9938
P	ALOS VERDES (2005)		RDBM TAG IN C B NLY CB BRONCO DR 4.9M N/O C/L $\&$ 27M W/O C/L PALOS VERDES DR E	Y	9940
P	ALOS VERDES (2005)		RDBM TAG IN E CB 600MM N/O CB END 5.2M E/O C/L LATIGO LN & 29M N/O C/L PALOS VERDES DR N	Y	10078
P	ALOS VERDES (2005)	261.710 79.769	L&BN IN S CB 300MM(1FT) E/O BCR @ SE COR 25TH ST & LELAND ST	Υ	10079
P	ALOS VERDES (2005)		USC&GS MON FL IN N END C. B. 14.3M(47FT) S/O BCR @ SE COR WESTERN AVE & 25TH ST MKD (Z 1217 1971)	Y	10080
P	ALOS VERDES (2005)		L&BN IN N CB (SERV RD) @ W END C. B. 25M(82FT) N/O C/L PALOS VERDES DR S & 15.2M(50FT) E/O C/L CONQUEROR DR	Υ	10081
P	ALOS VERDES (2005)		SPK IN CONC CB 47FT S/O BCR 40FT W/O C/L WESTERN AVE $\&$ 102FT S/O C/L CRESTWOOD ST	Y	10083
P	ALOS VERDES (2005)		L&SPK IN CB @ BCR 25M(82FT) NELY/O C/L WESTERN AVE & 5.5M(18FT) W/O C/L DOBSON AVE	Υ	10085
P	ALOS VERDES (2005)		L&DPW TAG IN W CB 600MM(2FT) N/O BCR @ NW COR HAWTHORNE BLVD & VALLON DR	Y	10087
P	ALOS VERDES (2005)		L&RCE TAG #5335 300MM WLY/O BCR 12.2M SWLY/O C/L CREST RD & 15.5M SELY/O C/L LA CROIX DR	Υ	10088
P	ALOS VERDES (2005)		L&RCE TAG #5335 IN CB @ BCR 12.2M SWLY/O C/L CREST RD & 15.5M NWLY/O C/L LA CROIX DR	Y	10089
В	ASELINE (2005)		L&SPK IN E CB HARBOR BLVD @ S END C. B. 12.8M(42FT) E/O C/L & 7.6M(25FT) N/O C/L 2ND ST	Y	10134
В	ASELINE (2005)		L&SPK IN S CB 1.5M(5FT) W/O BCR 4.6M(15FT) S/O C/L KNOLL DR (EXISELY) & 19.8M(65FT) W/O C/L FRONT ST	ГΥ	10135
В	ASELINE (2005)		L&T IN TOP N END CONC RET WALL @ SW COR FRONT ST & KNOLL DR (ENT FR N) 11.6M(38FT) S/O & 6.4M(21FT) W/O C/L INT	Y	10136
В	ASELINE (2005)		L&SPK IN CB RET 600MM(2FT) S/O BCR @ NE COR PACIFIC COAST HWY & VERMONT AVE	Υ	10137

QUAD YEAR	ELE' FOOT/	DESCRIPTION METER	BM N	IUMBER
BASELINE (2005)		L&SPK IN N CB 4M(13FT) E/O BCR @ NE COR LOMITA BLVD & PRESIDENTE AVE	Υ	10169
BASELINE (2005)		L&CALTRANS TAG IN CB RET 4.6M(15FT) E/O BCR @ NW COR LOMITA BL & WESTERN AVE	. Y	10170
BASELINE (2005)		RDBM TAG IN S CB 300MM(1FT) W/O BCR @ SW COR LOMITA BL & EBONY LANE	Υ	10171
BASELINE (2005)		RDBM TAG IN S CB 300MM(1FT) W/O BCR @ SW COR LOMITA BLVD & WALNUT ST	Υ	10172
BASELINE (2005)		L&BR IN CB RET 4.9M(16FT) W/O BCR @ SE COR LOMITA BL NARBONNE AVE	Υ	10173
BASELINE (2005)		RDBM TAG IN N CB 300MM(1FT) E/O BCR @ NE COR PACIFIC COAST HWY & ZAMPERINI WY	Y	10174
PALOS VERDES (2005)		L&TAG IN E CB 1.5M(5FT) S/O BCR @ SE COR WESTERN AVE & PALO VERDES DR N	Υ	10376
PALOS VERDES (2005)		DPW BM TAG IN S CB 300MM(1FT) W/O BCR @ SW COR WESTERN $\&$ CADDINGTON DR	Υ	10378
PALOS VERDES (2005)		RDBM TAG IN W CB 2.4M(8FT) N/O C/L PROD PARK WESTERN DR & 12.2M(40FT) W/O C/L WESTERN AVE	Υ	10379
PALOS VERDES (2005)		DPW BM TAG IN CB 300MM(1FT) N/O BCR @ NW COR BYNNER DR $\&$ WESTERN AVE	Y	10381
PALOS VERDES (2005)		LACE BR DISC 1.2M(4FT) N/O BCR 300MM(1FT) E/O CF @ LT STD 12.2M(40FT) ELY/O C/L WESTERN AVE & 20M(65.6FT) NWLY/O C/L DODSON AVE MKD (PBM 24-06528 1984)	Υ	10382
PALOS VERDES (2005)		COE BR DISC 2.1M(7FT) N/O 2ND BCR N IN W CB @ NW COR PALOS VERDES BLVD & VIA ROSA 8.5M(28FT) W/O & 49M(161FT) N/O C/L INT MKD (RDP-101 1988)	Υ	10383
PALOS VERDES (2005)		COE BR DISC 300MM(1FT) E/O BCR IN S CB @ SE COR PALOS VERDE BLVD & CALLE MIRAMAR MKD (RDP -102 1988)	3 Y	10384
PALOS VERDES (2005)		L&T IN S CB 300MM(1FT) E/O BCR @ SE COR PALOS VERDES DR N & ROLLING VISTA DR	Υ	10385
PALOS VERDES (2005)		DPW BM TAG IN S CB 7.3M(24FT) W/O BCR @ SW COR PALOS VERDE DR N & PALO VERDES DR E	SY	10386
PALOS VERDES (2005)		DPW BM TAG IN CB @ BCR NW COR PALOS VERDES DR N & DAPPLEGRAY LN 20.1M N & 6.7M W/O C/L INT	Y	10387
PALOS VERDES (2005)		DPW BM TAG IN N CB 300MM E/O BCR @ NE COR PALOS VERDES DR N & STRAWBERRY LN 15.2M E & 9.4M N/O C/L INT	Υ	10388
PALOS VERDES (2005)		DPW BM TAG IN S CB 5.5M E/O C/L PROD @ ENTRANCE TO DAPPLEGRAY SCHOOL 8.2M S/O C/L PALOS VERDES DR N & 322M W/STRAWBERRY LN	Y C	10389

QUAD YEAR	ELEV FOOT/N		BM N	UMBER
PALOS VERDES (2005)		DPW BM TAG IN CB 300MM N BCR 10.7M N/O C/L PALOS VERDES DR N & 5.8M E/O C/L ROLLING HILLS DR	ΙY	10390
PALOS VERDES (2005)		DPW BM TAG 300MM E/O BCR @ NE COR 17M N/O C/L PALOS VERDES DR N & 18M E/O C/L HAWTHORNE BLVD	Y	10391
PALOS VERDES (2005)	66.341 (DPW BM TAG IN N CB OF PARKING LOT PALOS VERDES ESTATES (MALAGA COVE PLAZA) 22.6M(74FT) S/O C/L PALOS VERDES DR W & 50.6M(166FT) W/O C/L VIA CHICO 19.5M(64FT) N/O CTR OF FOUNTAIN	Y	10392
PALOS VERDES (2005)		L&T IN S CB @ E END C. B. 4.6M(15FT) S/O C/L PALOS VERDES DR W 63M(207FT) W/O C/L (RD TO S) 483M(0.3MI) W/O VIA DEL PUENTE	Υ	10393
PALOS VERDES (2005)	99.619	DPW BM TAG IN WLY CB 1.3M(4.2FT) N/O BCR @ SW CB RET 7M(23FT WLY/O C/L PALOS VERDES DR W & 17.7M(58FT) SLY/O C/L VIA MONTE MAR (19FT ELY/O LARGE STONE)		10394
PALOS VERDES (2005)		CE BR CAP S END C. B. 1M(3.3FT) N/O BCR @ NE COR PALOS VERDES DR W (E BBL) & VIA CARRILLO MKD (BM 34-31B 1977 RE 22726)	Y	10396
PALOS VERDES (2005)		L&T IN N WALL C. B. 5.2M(17FT) W/O C/L PALOS VERDES DR W (W BBL) & 1.5M(5FT) S/O C/L PROD VIA CARRILLO	Y	10397
PALOS VERDES (2005)		DPW BM TAG IN E CB 600MM(2FT) S/O BCR @ SE COR PALOS VERDES DR W (E BBL) & VIA ZUMAYA (NR C. B.)	S Y	10398
PALOS VERDES (2005)	77.420	DPW BM TAG IN S WALL C. B. 5.2M(17FT) E/O C/L PALOS VERDES DR W (E BBL) & 11.6M(38FT) N/O C/L DRWY TO HSE #30502 250M(820FT) S/O C/L BERRY HILL DR	Y	10399
PALOS VERDES (2005)		L&BR IN W END C. B. 1.4M(4.6FT) N/O CF 8M(26FT) N/O C/L PALOS VERDES DR S (N BBL) & 86M(282FT) E/O C/L CRESTMONT LANE	Υ	10402
PALOS VERDES (2005)	71.109	DPW BM TAG IN E CB CONC DRWY TO CO FIRE STA #53 16.7M(54.8FT S/O C/L PALOS VERDES DR S (S BBL) & 78M(256FT) W/O C/L SEA COVI DR		10403
PALOS VERDES (2005)	161.607 I 49.258 I	DPW BM TAG IN N CB 2.7M(9FT) W/O BCR @ NW COR PALOS VERDES DR S & NARCISSA DR @ WLY END C. B.	Υ	10404
PALOS VERDES (2005)	122.466	L&RCE TAG #13095 IN S CB 8.2M(27FT) E/O W END CONC CB 10M(33FT) S/O C/L 25TH ST & 483M(0.3MI) W/O C/L MERMAID DR @ LT STD NR PALOS VERDES CITY LIMITS	Y	10407
BASELINE (2005)	3.416	L&SPK IN CONC HDWL 900MM(3FT) S/O NW COR 24.4M(80FT) E/O C/L SAMPSON WAY & 20M(66FT) S/O UTROS RESTAURANT L.A.H.D. #4-76 BERTH 73	Y	10409
BASELINE (2005)		DPW BM TAG IN N CB 1.8M(6FT) E/O BCR @ NE COR LOMITA BL & NORMANDIE AVE	Υ	10528
BASELINE (2005)		DPW BM TAG IN W CB 3.7M(12FT) S/O DRWY TO HSE #25107 NARBONNE AVE (PP #219613E)	Y	10550
BASELINE (2005)		DPW BM TAG IN E CB 16.2M(53FT) N/O C/L DRWY TO HSE #25118 NARBONNE AVE (NR PP #826780H)	Y	10551
BASELINE (2005)		DPW BM TAG IN W CB 9.8M(32FT) W/O BCR @ SW COR 254TH ST & NARBONNE AVE	Υ	10552

QUAD YEAR	ELE FOOT/	DESCRIPTION METER	BM N	UMBER
BASELINE (2005)		DPW BM TAG IN S CB 11.6M(38FT) E/O BCR @ SE COR PACIFIC COASTHWY & NARBONNE AVE	ГΥ	10553
BASELINE (2005)		DPW BM TAG IN E CB 1.2M(4FT) S/O BCR @ SE COR 248TH ST & NARBONNE AVE	Y	10861
BASELINE (2005)		DPW BM TAG IN N CB 1.2M(4FT) W/O BCR @ NW COR PACIFIC COAST HWY & AIRPORT DR	Y	10862
BASELINE (2005)		DPW BM TAG IN N CB 1M(3.3FT) W/O BCR @ NW COR PACIFIC COAST HWY & ROLLING HILLS WAY	Υ	10863
BASELINE (2005)		DPW BM TAG IN N CB 1M(3.3FT) E/O BCR @ NE COR PACIFIC COAST HWY & MADISON ST	Y	10864
BASELINE (2005)		DPW BM TAG IN N CB 1M(3.3FT) W/O BCR @ NW COR PACIFIC COAST HWY & OCEAN AVE	Y	10900
BASELINE (2005)		DPW BM TAG IN CONC BASE ON S SIDE OF NLY MOST COLUMN OF PED OVERPASS PACIFIC COAST HWY 14.3M(47FT) N/O C/L 37.2M(122FT) W/O E DRWY (NR SO HIGH SCHOOL 4801 PCH)	Υ	10901
BASELINE (2005)		DPW BM TAG IN N CB 1M(3.3FT) E/O BCR @ NE COR PACIFIC COAST HWY & W DRWY ENT TO SOUTH TORRANCE HIGH SCHOOL #4801 PCH	Y	10902
BASELINE (2005)		BT SPK IN CB RET @ SW COR OF RESTROOM # L.A.H.D. #240-63 23M(75.5FT)E/O C/L SAMPSON WAY & 402M(0.25MI) N/O C/L 22ND ST	Y	11005
BASELINE (2005)	48.826 14.882	L&T IN E CB 700MM(2.3FT) S/O BCR @ SE COR VERMONT AVE & 253RI ST) Y	11007
BASELINE (2005)		DPW BM TAG IN W CB 7M(23FT) N/O C/L EXIT DRWY KAISER PERMANENTE MED CTR 25825 VERMONT AVE 11.2M(37.1FT) W/O C/L (@ FIRE HYD)	Y	11008
BASELINE (2005)		L&SPK IN S CB 24M(79FT) W/O BCR @ SW COR GAFFEY ST & CAPITOI DR (@ W END C. B.)	- Y	11011
BASELINE (2005)		L&SPK IN SLY CB 9M(29.5FT) NWLY/O C/L PROD FRONT ST & 11M(36FT) SW/O C/L PACIFIC AVE	Y	11012
BASELINE (2005)	18.339 5.590	L&T IN E CB 760MM(2.5FT) S/O BCR @ SE COR HARBOR BLVD & 6TH ST	Y	11014
PALOS VERDES (2005)		DPW BM TAG IN N CB 1M W/O BCR @ NW COR RAWHIDE LN & PALOS VERDES DR N 19.8M W & 8.2M N C/L INT	Υ	11015
PALOS VERDES (2005)		DPW BM TAG IN E CB 16.8M(55FT) S/O C/L NLY MOST DRWY TO RIVERA HALL LUTHERAN SCHOOL #330 PALOS VERDES BLVD 9.8M(32FT) E/O C/L (@ LT STD #3007524E)	Υ	11017
PALOS VERDES (2005)		RDBM TAG IN N CB 6.1M(20FT) E/O C/L DRWY TO HSE #357 PALOS VERDES DR W	Y	11018
PALOS VERDES (2005)		RDBM TAG IN CB RET 2.9M(10FT) N/O BCR @ SW COR PASEO DEL MAR & PALOS VERDES DR W	Y	11019

QUAD YEAR	ELE ^r FOOT/	DESCRIPTION METER	BM N	IUMBER
PALOS VERDES (2005)		USC&GS BR DISC IN S END C. B. 240MM(0.8FT) W/O W CF $56M(184FT)$ S/O BCR @ SW COR PASO DEL MAR & PALOS VERDES DR W (W BBL) MKD (T 1217 1971)	Y	11020
PALOS VERDES (2005)		RDBM TAG 600MM(2FT) N/O BCR @ NW COR PALOS VERDES DR W (VBBL) & APSLEY RD	√ Y	11021
PALOS VERDES (2005)		DPW BM TAG IN W CB 1M(3.3FT) S/O BCR @ SW COR PALOS VERDES DR W (W BBL) & DALTON RD	Υ	11022
PALOS VERDES (2005)		L&BR IN W CB C/L MEDIAN 6.4M(21FT) S/O C/L PROD VIA MIROLA & 5.2M(17FT) E/O C/L PALOS VERDES DR W (W BBL) @ S END C. B.	Υ	11023
PALOS VERDES (2005)		DPW BM TAG IN S CB 2M(6.5FT) E/O BCR @ SE COR TYBURN RD & PALOS VERDES DR W (E BBL)	Y	11024
PALOS VERDES (2005)		L&BN IN E CB @ S END C. B. 104M(34FT) S/O C/L BERRY HILL DR & 5.2M(17FT) E/O C/L PALOS VERDES DR W (E BBL) @ MI MKR 0.42	Y	11025
PALOS VERDES (2005)		DPW BM TAG IN E CB 1M(3.3FT) N/O BCR @ NE COR PALOS VERDES DR W (E BBL) & RUE BEAUPRE	Υ	11026
PALOS VERDES (2005)		L&BR IN W CB 1M(3.3FT) S/O S END C. B. 4.3M(14FT) W/O C/L PALOS VERDES DR S (W BBL) & 320M(0.2MI) S/O C/L HAWTHORNE BL 4M(13FT) N/O NLY P/L POINT VICENTE PARK	Y	11027
PALOS VERDES (2005)		L&BR IN WLY CB 300MM(1FT) S/O NLY END C. B. 19.5M(64FT) NLY OF C/L MOST SLY DRWY TO POINT VICENTE PARK & LT HSE 31550 PALO VERDES DR S 14.3M(47FT) W/O C/L	Y S	11028
PALOS VERDES (2005)		L&N IN SW CB RET 6M(19.7FT) E/O BCR 5.5M(18FT) S/O C/L PALOS VERDES DR S (S BBL) & 13.8M(45FT) W/O C/L SEAHILL DR	Υ	11030
PALOS VERDES (2005)		L&N IN S CB 5M(16.5FT) E/O BCR @ SE COR PALOS VERDES DR S (S BBL) & SEAHILL DR	Y	11031
PALOS VERDES (2005)		USC&GS BR DISC IN E END C. B. 10.4M(34FT) N/O C/L PALOS VERDES DR S & 312M(0.2MI) W/O C/L SCHOONER DR OPP HSE #4319 MKD (X 1312 1978)	Y	11032
PALOS VERDES (2005)		FC TAG IN N CB @ W END C. B. 2.4M(8FT) W/O BCR @ NW COR PALOS VERDES DR S & SEACLIFF DR	3 Y	11033
PALOS VERDES (2005)		L&SPK IN N CB 14.2M(46.6) W/O BCR @ W END 2ND C. B. @ NW COR 25TH ST & MERMAID DR	Υ	11034
PALOS VERDES (2005)		L&N IN N CB 1M(3.3FT) W/O BCR @ E END C. B. @ NW COR 25TH ST & ANCHOVY AVE	Υ	11035
PALOS VERDES (2005)	250.085 76.226	L&SPK IN S CB 1.3M(4.3FT) W/O BCR @ SW COR 25TH ST & MEYLER ST	Υ	11036
PALOS VERDES (2005)		CS BM MON IN S END C. B. 8.2M(27FT) S/O BCR @ SW COR WESTERN AVE & PENINSULA VERDE DR MKD (BM 35-3A 1970 RE 5869)	Υ	11037
PALOS VERDES (2005)		CO ENGR TAG IN E CB N END C B 2M S/O BCR @ SE COR WESTERN AVE & TOSCANINI DR 19.8M S & 12.2M E/O C/L INT	Υ	11038

QUAD YEAR	ELE FOOT/	DESCRIPTION METER	BM N	IUMBER
PALOS VERDES (2005)	295.825 90.168	L&T IN W CB 1.2M(4FT) S/O BCR @ SW COR WESTERN AVE & TRUDIE DR	Y	11039
PALOS VERDES (2005)		L&BR IN WLY CB 1.1M(3.6FT) NLY/O END OF CB @ GUARD RAIL 12.2M(40FT) W/O C/L WESTERN AVE & 402M(0.25MI) SLY/O 1ST ST	Y	11040
PALOS VERDES (2005)		DPW BM TAG IN CONC CB 7.3M S/O C/L PALOS VERDES DR E & NR C/PROD HEADLAND DR @ E SIDE DRWY TO HSE #28328	L Y	11042
PALOS VERDES (2005)		L&BN IN SLY CB SILVER SPUR RD E END C B 9.7M S 16.2M WLY/O C/L MARINA DR	Y	11044
PALOS VERDES (2005)		BT SPK IN CB RET NR E END C B @ NW COR 9.3M W/O C/L MIRALEST DR (W BBL) & 4.3M N C/L VIA SIENA	ΕY	11045
PALOS VERDES (2005)		DPW BM TAG IN E CB 1M N BCR @ NE COR MIRALESTE DR (W BBL) & VIA COLINITA 11.5M N & 4.5M E/O C/L INT	Y	11046
PALOS VERDES (2005)		DPW BM TAG IN N CB 1M E/O BCR @ NE COR CREST RD & COUNTRY MEADOW RD 15.8M E & 12.2M N/O C/L INT	Y	11047
PALOS VERDES (2005)		DPW BM TAG IN W CB 1M N/O BCR @ NW COR CREST RD & HAWTHORNE BLVD 20.7M N & 12.2M W/O C/L INT	Υ	11048
PALOS VERDES (2005)		L&T IN W CB NR BCR @ NW COR HAWTHORNE BLVD & VIA RIVERA 24M N & 6M W/O C/L INT	Y	11049
PALOS VERDES (2005)		CSBM MON 1M(3.3FT) S/O S CF @ C. B. 18M(59FT) S/O C/L PALOS VERDES DR N & 11M(36FT) E/O ELY MOST DRWY TO ROLLING HILLS CHURCH #2222 MKD (BM 49-13 1964 RE 5869)	Y	11258
PALOS VERDES (2005)		DPW BM TAG IN S CB MEDIAN 300MM W/O BCR 10M N C/L PALOS VERDES DR N & 18M W/O C/L VIA ALAMEDA	Y	11259
PALOS VERDES (2005)		DPW BM TAG IN E CB 1M(3.3FT) N/O BCR @ NE COR PALOS VERDES DR W & VIA MONTE MAR	Y	11260
PALOS VERDES (2005)		USGS MON IN LRG ROCK NR CTR OF MEDIAN 4.6M(15FT) N/O S CB MEDIAN 500M(0.3MI) W/O C/L CRESTMONT LN ON PALOS VERDES DR S MKD (Y 1312 1978) MKR 2FT E/O MON		11262
PALOS VERDES (2005)		DPW BM TAG IN S CB @ BCR @ SE COR PALOS VERDES DR S & BARKENTINE RD (N)	Y	11263
PALOS VERDES (2005)		DPW BM TAG IN S CB 1M(3.3FT) W/O BCR @ SW COR PALOS VERDES DR S & SEACOVE DR	Y	11264
PALOS VERDES (2005)		DPW BM TAG IN S CB 150MM(0.5FT) W/O BCR @ SW COR PALOS VERDES DR S & NARCISSA DR	Y	11265
PALOS VERDES (2005)		DPW BM TAG IN S CB 31M(100FT) W/O BCR @ SW COR 25TH ST & PATTON AVE (@ LT STD)	Y	11267
PALOS VERDES (2005)		L&T IN S CB 700MM(2.3FT) E/O BCR @ SE COR 24TH ST & GRAND AVE (@ PARK)	Y	11268
PALOS VERDES (2005)		DPW BM TAG IN S CB 1M(3.3FT) W/O BCR @ SW COR PACIFIC AVE & HAMILTON AVE	Y	11269

QUAD YEAR	ELE' FOOT/	V DESCRIPTION METER	BM N	IUMBER
PALOS VERDES (2005)	70.259 21.415	L&T IN E CB 1M(3.3FT) S/O BCR @ SE COR PACIFIC AVE & 20TH ST	Υ	11270
PALOS VERDES (2005)	55.810 17.011	SPK IN S CB @ W END C. B. @ SW COR 15TH ST & BEACON ST	Υ	11271
PALOS VERDES (2005)	40.281 12.278	L&T IN E CB HARBOR BLVD 9M(29.5FT) E/O C/L NR C/L PROD GULCH RD	Υ	11272
PALOS VERDES (2005)		L&T IN ELY CB C/L MEDIAN 600MM(2FT) E/O C/L WESTERN AVE @ BC 483M(0.3MI) N/O C/L DODSON AVE	Y	11273
PALOS VERDES (2005)		DPW BM TAG IN E CB 300MM(1FT) S/O BCR @ SE COR 9TH ST & WESTERN AVE	Υ	11274
PALOS VERDES (2005)	329.780 100.517	L&BN IN N CB 5M(16.5FT) E/O BCR @ NE COR WESTERN AVE & 1ST S	ГΥ	11275
PALOS VERDES (2005)		DPW BM TAG IN E CB PALOS VERDES DR E 7.5M S/O C/L & 3.4M E/O C/L DRWY TO HSE $\#27804$	Y	11276
PALOS VERDES (2005)		CSBM MON IN SE COR OF DECORATIVE ROCK PILLAR @ NW COR PALOS VERDES DR E & HEADLAND DR (W) 4M W & 20M N/O C/L INT MKD (BM 36-6A 1975 RE 7078)	Y	11277
PALOS VERDES (2005)		L&T E CB 600MM N BCR @ NE COR PALOS VERDES DR (E) & MIRALESTE PLAZA 22M N & 5.4M E/O C/L INT	Y	11278
PALOS VERDES (2005)		DPW BM TAG IN DRWY CB @ HSE #4525 PALOS VERDES DR E 11M W/O C/L & 39M N/O C/L LA VISTA VERDE	Υ	11279
PALOS VERDES (2005)		DPW BM TAG IN N END C B 5.5M W/O C/L PALOS VERDES DR E & 322M S/O C/L VISTA DEL MAR	/I Y	11280
PALOS VERDES (2005)		DPW BM TAG IN CONC HDWL NR SLY END 7.3M WLY/O C/L PALOS VERDES DR E & 1.75K S/O VISTA DEL MAR	Y	11281
PALOS VERDES (2005)		DPW BM TAG IN CONC HDWL NR SLY END 7.3M WLY/O C/L PALOS VERDES DR E & 1.75K S/O VISTA DEL MAR	Υ	11282
PALOS VERDES (2005)		DPW BM TAG IN E CB 1M N BCR @ NE COR MIRALESTE DR & CHANDELEUR DR 16M N & 12M E/O C/L INT	Υ	11283
PALOS VERDES (2005)		DPW BM TAG IN S CB HAWTHORNE BLVD 1M E/O BCR 12.8M S/O C/L 8 30.5M E/O C/L SILVER SPUR RD	k Y	11284
PALOS VERDES (2005)		SPK IN N END C. B. 4.3M(14FT) S/O BCR @ SW COR WESTERN AVE & BYNNER AVE	Υ	11285
PALOS VERDES (2005)		DPW BM TAG IN S END OF CROSS GUTTER @ ENT TO RECYCLE CENTER 26301 CRENSHAW BLVD 18M W/O C/L & 5M S/O C/L DRWY	Υ	11286
BASELINE (2005)	51.474 15.689	L&DPW TAG IN W CB ESPLANADE AV 2.4M(8FT) N/O CL PROD AVENUI I	Ē Y	12109
BASELINE (2005)		L&DPW TAG IN S CB 300MM(1FT) W/O BCR @ SW COR PACIDIC COAST HWY & VISTA DEL PARQUE (WLY)	Y	12111

QUAD YEAR	ELE FOOT/	DESCRIPTION METER	BMN	IUMBER
BASELINE (2005)		L&DPW TAG IN S CB 8.2M(27FT) W/O BCR @ SW COR PACIFIC COAST HWY & HAWTHORNE BL	Y	12112
BASELINE (2005)		L&DPW TAG IN S CB 6.1M(20FT) E/O ECR @ SE COR PACIFIC COAST HWY & HAWTHORNE BL	Υ	12113
BASELINE (2005)		L&DPW TAG IN N CB 300MM(1FT) W/O ECR @ NW COR PACIFIC COAST HWY & E ENT TO SOUTH HIGH SCHOOL	Y	12114
PALOS VERDES (2005)		L&DPW TAG IN S CB 300MM(1FT) E/O ECR @ SE COR LOMITA BL & WALNUT ST	Υ	12139
PALOS VERDES (2005)		L&DPW TAG IN N CB LOMITA BL & 12.2M(40FT) W/O C/L PROD BELLA PORTE	Y	12140
PALOS VERDES (2005)		COE BR DISK IN W CB 600MM(2FT) N/O BCR @ NW COR PALOS VERDES DR (SERVICE RD) & CALLE MIRAMAR MKD (RDP 103 1988)	Υ	12141
PALOS VERDES (2005)		PK&W IN W CB 300MM(1FT) S/O ECR @ SW COR PALOS VERDES DR 8 PASO DE LA PLAYA	k Y	12142
PALOS VERDES (2005)		L&DPW TAG IN N CB PALOS VERDES DR W 6.1M(20FT) W/O DRWY @ HSE #525 @ FH	Υ	12144
PALOS VERDES (2005)		L&DPW TAG IN N CB 300MM(1FT) E/O BCR @ NWLY COR PALOS VERDES DR S & PALOS VERDES DR E	Υ	12145
PALOS VERDES (2005)		L&DPW TAG IN N CB 300MM(1FT) E/O BCR @ NELY COR PALOS VERDES DR S & PALOS VERDES DR E	Y	12146
PALOS VERDES (2005)		L&DPW TAG IN S CB 300MM(1FT) E/O ECR @ SE COR PALOS VERDES DR S & LA ROTONDA DR	Υ	12147
PALOS VERDES (2005)		L&TAG (# ILLEGIBLE) IN S CB 7.6M(25FT) W/O BCR @ SW COR 25TH ST & GUNNELL AV	Υ	12148
PALOS VERDES (2005)	376.368 114.717	L&T IN S CB 300MM(1FT) E/O ECR @ SE COR 25TH ST & MORAY AV	Υ	12149
PALOS VERDES (2005)		L&DPW TAG IN E CB 300MM(1FT) N/O ECR @ NE COR PALOS VERDES DR W & ALIDA DR	Y	12150
PALOS VERDES (2005)		L&DPW TAG IN S CB 13.7M(45FT) E/O C/L MOST SLY DRWY TO POINT VICENTE PARK & LIGHT HSE @ #31550 PALOS VERDES DR S	Υ	12151
PALOS VERDES (2005)		L&BR IN S CB PALOS VERDES DR S & 548M(1800FT) W/O C/L CRESTMOUNT LN & 1.2M(4FT) W/O C.B.	Y	12152
PALOS VERDES (2005)		L&DPW TAG IN S CB 300MM(1FT) W/O BCR @ SW COR PALOS VERDE DR S & CRESTMOUNT LN	SY	12153
PALOS VERDES (2005)		L&DPW TAG IN N CB 300MM(1FT) W/O ECR @ NW COR PALOS VERDES DR S (SERVICE RD) & SCHOONER RD	Υ	12154
PALOS VERDES (2005)		L&DPW TAG IN E CB 300MM(1FT) N/O ECR @ NE COR SIGNAL ST & SSND ST	Υ	12155
PALOS VERDES (2005)		L&DPW TAG IN E CB 300MM(1FT) S/O BCR @ SE COR SIGNAL ST & 22ND ST	Y	12156

QUAD YEAR	ELE ^V FOOT/	DESCRIPTION METER	BM N	UMBER
BASELINE (2005)		L&T IN CONC NR LT STD 600MM(2FT) S/O CF OF SLY CB RET ON C/L PROD S GAFFEY ST (TO THE NORTH) & HAMILTON PL @ HSE #715	Y	12157
BASELINE (2005)		L & RCE CITY ENG TAG IN E CB 300MM(1FT) S/O BCR @ SE COR PACIFIC AV & 15TH ST	Y	12158
PALOS VERDES (2005)	262.157 79.906	L&N IN N CB 600MM(2FT) W/O ECR @ NW COR 25TH ST & LELAND AV	Y	12159
PALOS VERDES (2005)		L&DPW TAG IN N CB 300MM(1FT) W/O ECR @ NW COR 25TH ST & CONSTELLATION WY	Y	12160
BASELINE (2005)		L&DPW TAG IN E CB OF PLANTER NR ENTRANCE TO 3171 N GAFFEY ST 15.2M(50FT) W/O C/L (6.1M(20FT) N/O & 4.6M(15FT) W/O PP#391286M)	Υ	12161
BASELINE (2005)		L&DPW TAG IN CONC BASE OF SLY GATE POST @ ENT TO 3181 N GAFFEY ST (HARBOR CITY LITTLE LEAGUE PARK) 15.2M(50FT) W/O C/L (4.6M(15FT) S/O & 4.6M(15FT) W/O PP#17544M)	Υ	12162
BASELINE (2005)		L&DPW TAG IN W CB 300MM(1FT) N/O BCR @ NW COR N $$ GAFFEY ST $$ WESTMONT DR $$	Y	12163
BASELINE (2005)		L&DPW TAG IN W CB 300MM(1FT) S/O ECR @ SW COR N GAFFEY ST δ WESTMONT DR	k Y	12164
BASELINE (2005)		L&SPK IN E CB 300MM(1FT) N/O ECR @ NE COR N GAFFEY ST & BATTERY ST	Y	12165
BASELINE (2005)		L&SPK IN E CB 1.5M(5FT) S/O BCR @ SE COR N GAFFEY ST & BATTERY ST	Υ	12166
BASELINE (2005)		SPK IN N CB OF MOST NLY ENT TO PARKING LOT $18.3M(60FT)$ W/O C/SAMPSON WY $183M(600FT)$ S/O C/L $6TH$ ST $30.5M(100FT)$ S/O S SIDE ACAPULCO RESTAURANT (ACROSS FROM)	- Y	12167
BASELINE (2005)		L&DPW TAG IN W CB 4.6M(15FT) S/O ECR @ SW CORN N HARBOR BL & N BEACON ST @ S END OF C.B.	Y	12168
BASELINE (2005)		RR SPK IN E CB 7.6M(25FT) E/O C/L N GAFFEY ST 483M(0.3MI) N/O C/L WESTMONT DR $1.5\mathrm{M}(5\mathrm{FT})$ W/O PP#54755M	Y	12169
BASELINE (2005)		L&DPW TAG IN E CB 300MM(1FT) S/O BCR @ SE COR PACIFIC COAST HWY & VERMONT AV	Y	12170
BASELINE (2005)		L&DPW TAG IN E CB VERMONT AV 15.2M(50FT) S/O C/L OF MOST SLY ENT TO KEN MALLOY HARBOR REG PARK IN S WALL C.B. NR INT NORMANDIE AV	Υ	12171
PALOS VERDES (2005)		L&DPW TAG IN E CB @ 2020 S WEATERN AV (THE ESTATES) 91M(300FT) S/O C/L 19TH ST @ FH	Y	12172
PALOS VERDES (2005)		L&DPW TAG IN E CB 300MM(1FT) N/O ECR @ NE COR SAMPSON WY 8 NAGOYA WY	Y	12173
PALOS VERDES (2005)		L&DPW TAG IN N CB 300MM(1FT) E/O BCR @ NE COR PALOS VERDES DR N & SENATOR AV	Y	12174

QUAD YEAR	ELE FOOT/	DESCRIPTION I METER	BM N	UMBER
PALOS VERDES (2005)		L&DPW TAG IN W CB 3M(10FT) S/O BCR @ NW COR PALOS VERDES DR N & PALOS VERDES DR E	Y	12175
PALOS VERDES (2005)		L&MWD TAG (MKD POT) IN W CB C/L MEDIAN MONTECILLO DR 30.5M(100FT) N/O C/L PALOS VERDES DR N & 15.2M(50FT) N/O S END OF MEDIAN	Y	12176
PALOS VERDES (2005)		L&DPW TAG IN NW COR C.B. 6.1M(20FT) E/O C/L PALOS VERDES DR E & 27.4M(90FT) S/O C/L ROCKINGHORSE RD	Y	12177
PALOS VERDES (2005)		SPK & DPW W ON TOP OF GUARD RAIL POST NR N END 13.7M(45FT) S/O & 4.6M(15FT) E/O C/L INT PALOS VERDES DR E & SUNNYSIDE RIDGE	Y	12178
PALOS VERDES (2005)		L&DPW TAG IN SE COR C.B. 33.5M(110FT) N/O & 6.1M(20FT) W/O C/L INT PALOS VERDES DR E & SUNNYSIDE RIDGE	Y	12179
PALOS VERDES (2005)		L&T IN E CB 12.2M(40FT) S/O BCR @ SE COR WESTERN AV & SUMMERLAND AV	Y	12180
PALOS VERDES (2005)		L&T IN E CB 300MM(1FT) N/O BCR @ SE COR MIRALESTE DR & 1ST ST NR END OF CB	Y	12181
PALOS VERDES (2005)		L&T IN E CB 300MM(1FT) S/O ECR @ NE COR MIRALESTE DR & 1ST ST NR END OF CB	Y	12182
PALOS VERDES (2005)		L&DPW TAG IN E CB PALOS VERDES DR E 4.6M(15FT) S/O C/L DR TO HSE#4224 61M(200FT) N/O C/L CORSINI PL	Y	12183
PALOS VERDES (2005)		L&T IN E CB PALOS VERDES DR E (SERVICE RD) 300MM(1FT) N/O ECR @ NW COR INT GANADO DR	Y	12184
PALOS VERDES (2005)		L&DPW TAG IN N CB PALOS VERDES DR N 300MM(1FT) E/O BCR @ NE COR TO ENT DAPPLEGRAY SCHOOL 0.2MI W/O C/L STRAWBERRY LN	Y	12185
PALOS VERDES (2005)		L&DPW TAG IN NLY CB 300MM(1FT) E/O BCR @ NE COR PALOS VERDES DR N & CRENSHAW BL	Υ	12186
PALOS VERDES (2005)		SPK IN NW COR CONC LACFCD CLEAN OUT STRUCTURE 13.7M(45FT) E/O & 12.2M(40FT) S/O C/L INT CRENSHAW BL & HIDDEN LN 1.2M(4FT) E/O CF & 4.6M(15FT) S/O C.B.	Y	12187
PALOS VERDES (2005)		L&DPW TAG IN N CB 7.6M(25FT) W/O ECR @ NW COR PALOS VERDES DR N (N BARREL) & VIA LAS VEGAS	Υ	12188
PALOS VERDES (2005)	,	L&DPW TAG IN E CB 300MM(1FT) N/O ECR @ NE COR CRENSHAW BL & CREST RD	Y	12189
PALOS VERDES (2005)		L&DPW TAG IN E CB 300MM(1FT) N/O ECR @ NE COR HAWTHORNE BL & RHONE DR	. Y	12190
PALOS VERDES (2005)		L&LS#5411 TAG IN E CB 600MM(2FT) S/O BCR @ SE COR HAWTHORNE BL & RHONE DR	Y	12191
PALOS VERDES (2005)		COPPER BOLT AND DISC IN FLOOR OF WHARF 77FT S/O SW COR OF WHAREHOUSE @ BERTH #60 26FT E/O SW COR OF WHARF DESIGNATED TIDAL 8 BY USC&GS MKD (8 14FT ABOVE MLLW)	Y	TIDAL8

03/17/2009

LOS ANGELES COUNTY PUBLIC WORKS SURVEY SECTION

PAGE 19

BM NUMBER

QUAD ELEV DESCRIPTION

QUAD ELEV YEAR FOOT/METER